# Landmark Tree Nomination Case Report

July 2, 2015

Project Address: 46 Cook Street

Zoning: RH-2–Residential House, Two Family

Block/Lot: 1067/033

Hearing Date:

Property Owner: Dale T. Rogers Trust

P.O. Box 590814

San Francisco CA, 94159

Staff Contact: Jon Swae – (415) 575-9069 jon.swae@sfgov.org

Reviewed By: AnMarie Rodgers – Senior Policy Advisor

anmarie.rodgers@sfgov.org

1650 Mission St. Suite 400 San Francisco, CA 94103-2479

Reception:

415.558.6378

Fax:

415.558.6409

Planning Information: 415.558.6377

#### **BACKGROUND**

On June 18th, the Commission considered whether to approve the nomination of a Norfolk Island Pine tree located in the rear yard of a private property (46 Cook Street) for landmark status. The Commission decided to continue the item until the July 2nd hearing. A neighboring resident has completed a landmark tree nomination application and requested the Commission to consider initiating the nomination and the landmark tree nomination process. On June 10th, the Director of Public Works issued an Emergency Protection Order (EPO) temporarily protecting the tree and requiring a permit and review by Public Works staff of any proposed removal of the tree. The EPO (attached) is currently protecting the tree during consideration by the Commission on whether to pursue the landmark nomination.

Commission approval of the landmark nomination will NOT grant landmark status to the tree. It will start the landmark tree nomination and evaluation process (described below). The action before the Commission is to consider approval of a resolution to nominate the tree on the subject property; thereby enabling further consideration of landmarking by the Urban Forestry Council (hereinafter "UFC") and, upon advice of the UFC, final landmark consideration by the Board of Supervisors.

#### LANDMARK TREE NOMINATION PROCESS

- Per the Public Works Code (Article 16, <u>Sec 810</u>), trees are capable of being nominated for landmark designation by the Board of Supervisors, Planning Commission, Historic Preservation Commission, city department heads or by property owners with a tree of exceptional quality or significance on their property. Additionally, members of the public may request one of the authorized nominators above to nominate a tree.
- Once nominated, a tree receives protected status throughout the landmark tree evaluation
  process. It should be noted that this particular tree has already received protection through an
  Emergency Protection Order issued by the Director of Public Works.

- Once a nomination is received, the UFC will conduct a formal evaluation of the tree for landmark status and make a recommendation to the Board of Supervisors. This process involves the following:
  - 1. A hearing at the Urban Forest Council's Landmark Tree Committee where both the property owner and nominating party will have the opportunity to testify and provide evidence about the characteristics of the tree that pertain to landmark decisions. The Landmark Tree Committee will vote on whether to forward the nomination to the full Urban Forestry Council with either a recommendation to landmark the tree, a recommendation NOT to landmark the tree, or with no recommendation.
  - 2. A hearing at the full Urban Forestry Council, where the UFC will vote on whether to forward the nomination to the Board of Supervisors with either a recommendation to landmark the tree, a recommendation NOT to landmark the tree, or with no recommendation.
  - 3. Three hearings at the Board of Supervisors including a Committee hearing and two hearings at the Full Board. The Full Board will vote to make the final decision on whether to grant landmark status to a tree or not.

#### TREE & PROPERTY INFORMATION

As of the writing of this case report, City staff have limited information on the tree proposed for nomination. The nomination application (attached) submitted by the neighboring property owner includes photos of a Norfolk Island Pine tree of large stature located in a rear yard with a stated estimated age of 100+ years.

The Planning Department's Property Information Map indicates that the building (built date of "1900¹") located on the parcel is a Type A - Historic Resource. Featured in the book, <u>Here Today: San Francisco's Architectural Heritage</u>, the text related to the subject property reads, "46 Cook Street (c. 1870) George J. Smith, a director of the Odd Fellows, planted his estate with many trees which he obtained from the cemetery. Today all that remains on his property is a one-story Italianate home and carriage house." San Francisco's practice of historic preservation would traditionally protect landscaping on properties identified as known historic resources where the landscaping is determined to be a significant feature of the property or significant to the setting of the property. In this case, the property's designation of "Type A" indicates that property is a known historic resource but the reference to the significance of the "many trees obtained from the cemetery" in relationship to the tree proposed for nomination would need further research. Planning Department staff has determined that no current or proposed projects under the dripline of the tree would be affected by the nomination. The nomination would not result in any delay or interference with a pipeline development project.

If the nomination is approved by the Commission, Urban Forestry Council members and Department of the Environment staff will conduct a site visit to evaluate the tree and conduct a formal evaluation

SAN FRANCISCO
PLANNING DEPARTMENT

<sup>&</sup>lt;sup>1</sup> Properties recorded with a built date of 1900 may indicate the actual built date but more likely indicate an unknown, but early, date of construction.

<sup>&</sup>lt;sup>2</sup> Roger Olmsted & T.H. Watkins, Here Today: San Francisco's Architectural Heritage (San Francisco: Chronicle Books, 1978).

including assessments of rarity, physical attributes, historical significance, environment and cultural relevance.

#### PLANNING DEPARTMENT RECOMMENDATION

Given the property's historic significance and the images provided in the nomination application, staff feels the tree is worthy for further evaluation for landmarking by the City's designated urban forestry advisory body, the Urban Forestry Council. The Department recommends the Commission initiate the nomination process for the tree located at 46 Cook Street by approving a resolution stating this.

#### **ATTACHMENTS**

- A. Landmark Tree Nomination Form (46 Cook Street)
- B. Public Works Tree Protection Order (46 Cook Street)

Dear San Francisco Planning Commission Member,

Thank you for taking the time to give this Landmark Tree Nomination Form for the Norfolk Island Pine residing at 46 Cook St. your attention.

This cover letter serves to reiterate the importance of timely and immediate action on this issue, should you choose to participate in the cause. You are the last hope of preserving this final remaining magnificent tree on the property so we hope your interest will align with that of the folks in this neighborhood, and city. This particular tree has provided health and well-being to our neighborhood for over the last century, and preserving it directly aligns with San Francisco's General Plan objective to maintain the desirable quality and unique character of the city.

The Norfolk Island Pine described in this Landmark Tree Nomination Form shares the property with two historically landmarked buildings, sharing a priceless piece of San Francisco history and continuously providing benefits to the local community as described in the form. Additionally, removal of the tree has been deemed unnecessary by several sources, also described in the attached form.

If you feel as strongly as numerous San Francisco residents about the unnecessary removal of this historic tree, an <u>immediate nomination</u> to propose landmark status for this tree is necessary. The crews were on-site all last week and could show up again any day to begin cutting down this tree. The urban forestry office explained that a nomination will result in the tree being temporarily protected while a decision is being made.

Additionally, a local television news channel has been alerted of the situation and is prepared to cover the issue and the organized protest should the tree removal process begin.

We are not asking you to make a decision to save or not save this tree. The city has an established process to determine what types of trees should be protected. All we ask of you is swift action to initiate the established process by nominating this tree for review. We trust the process will render the appropriate decision about whether or not the tree will be landmarked.

Thank you for your time and attention. We look forward to a response as soon as possible.

If any additional information is needed, feel free to reach out to any of the following individuals:

Richard Worn (neighbor and landmark tree form submitter): 415.307.9699

Levi Leavitt (property tenant): 808.635.7959 Jen Leavitt (property tenant): 661.373.6970

#### **Landmark Tree Nomination Form**

**Disclaimer:** Any information you include on this form will be part of the public record. Anyone may request to see the information you submit for a landmark tree nomination. For more legal information, see the last page of this form.

#### Who can nominate a landmark tree?

- The Board of Supervisors, Planning Commission, and Landmarks Preservation Advisory Board may nominate a tree.
- The head of a City department or agency may nominate a tree on property under their jurisdiction. City departments and agencies should conduct an internal approval process before nominating a tree.
- A property owner may nominate a tree on his or her property.
- A member of the public may ask an authorized nominator to nominate a tree.

#### Please note that a permit will be required for any future removal of a landmark tree.

Pursuant to Ordinance 0017-06 and Public Works Code 810, the Urban Forestry Council requests the following information.

I am one of the following authorized nominator Property owner Board of Supervisor member Head of a city department or a Planning Commission member	
Landmarks Preservation Adviso	ory Board member
Authorized nominator (Supervisor, Planning Commission, Landmarks Advisory Board, Head of City Department, Property Owner):	Member of the public who initiated nomination (if applicable):
	RICHARD WORN
Name	Name 60 COOK STREET
Address	Address SAN PRANCISCO, CA 9411B
Address	Address 415.307.9699
Phone (day)	Phone (day)
Fax #	Fax # W- Chamb@yahoo.com
Email	Email
I am an authorized nominator and I support this nomination.	I am the property owner and I grant permission for city staff to evaluate the nominated tree on the property with advance notice.
Signature	Signature
Date	Date

The Urban Forestry Council will use the following criteria to evaluate each potential landmark tree. If you need more space to describe the tree, please attach additional sheets.

# TREE DESCRIPTION

		4.0-05
Tree name (species	and common name): ARAUCARIA HETER	OPHYLLA (NORF
Number of trees: _	ONE	
Street address: 4	LO COOK STREET, SAN FRANCISCO	0, CA 94118
Location of Tree:	☐ Front yard ☐ Rear yard ☐ Side yard ☐ Corne	er-side yard
	☐ Public right-of-way ☐ Public lands ☐ Not sure	
	Other:	
		4
If the tree which ex	ctends beyond multiple properties:	
	Which part of the tree does so?	
	☐ Trunk ☐ Canopy	
	Where in the neighboring area?	
	☐ Front yard ☐ Rear yard ☐ Side yard ☐ Corne	er-side yard
GPS units (OPTION	AL):	
Height	<u>† 100</u> feet	
Average canopy wid	dth feet edge to opposite edge of tree canopy	
Circumference at ch	nest levelinches unk at 4.5 ft off the ground. http://www.isa-arbor.com/publications/tree-o	ord/heritage.aspx
Circumference at gr	round level 138 inches unk on the ground where the trunk meets the soil.	

Rarity
Rarity: X_RareUncommonCommonOther Unusual species in San Francisco or other geographic regions.
Comment: THE VEBAN FOREST MAP OF SAN PRANCISCO SHOWS ONLY
NO NORFOLK PINES LISTED IN THE CITY.
<u>Physical</u>
Size: X LargeMediumSmall  Notable size compared to other trees of the same species in San Francisco.
Comment: APPEARS TO BE AMONGST THE TALLEST IN SAN
PRANLISCO PER THE URBAN FOREST MAP AND PHYSICAL OBSERVATIO
Age: Significantly advanced age for the species.
Comment: BASIED ON A TREE RING COUNT OF THE NORFOLK PINE'S SISTER!
TREE WHICH WAS RECENTLY REMOVED, THE TREE IS AROUND 120 YEARS OLD POSSIBLE DATING CAN ALSO BE DERIVED PROM EXHIBITS B.1-8.3.  Distinguished form: X YesNo  Tree is an example of good form for its species, has a majestic quality or otherwise unique structure.
Describe: THIS NORFOLK PINE'S UNIQUE SYMMETRICAL STRUCTURE
AND SIZE DOMINATES THE NEIGHBURHOOD. SEE EXHIBITS A.I-A.T.
Tree condition:
Describe: THE TREE'S HEIGHT AND LOCATION ENABLES IT TO PREQUENTLY
COLLECT FOG FROM THE SK! AND CREATE A MICROCLIMATE, ENSURING INDEFINITE WATER SUPPLY _ TO THE TREE AND SURROUNDING CANOPY.
<u>Historical</u>
Historical Association:  Yes None apparent Related to a historic or cultural building, site, street, person, event, etc.
Describe nature of appreciation: THE TREE IS IN BETWEEN TWO LANDMARKED
BUILDINGS ON THE PROPERTY - ONE OF THE OLDEST VICTORIAN AND CARRIAGIE HOUSES IN THE RICHMOND DISTRICT.  Profiled in a publication or other media: _X Yes Unknown  Tree has received coverage in print, internet, video media, etc. Attach documentation if appropriate.  Describe coverage: _SEE _EXHIBITS B.1-B.3.

<u>Environmental</u>
Prominent landscape feature: X YesNo A striking and outstanding natural feature.  Describe, attach photo if possible: THS STRIKING AND LARGE TREE CAN BE CUENCLY
SEEN PROM MANY PARTS OF THE INNER RICHMOND SEE EXHIBITS A.I-A.F.
Low tree density:LowX_ModerateHigh  Tree exists in a neighborhood with very few trees.  Describe:T_ISTREETALLEST_IN_ITSNETGHSBORHOOD, ASWELL_AS
SEVERAL SURROUNDING NEILAHBORHOODS.
Interdependent group of trees:YesX_No This tree in an integral member of a group of trees and removing it may have an adverse impact on adjacent trees.  Describe:
Visible or Accessible from public right-of-way: X YesNo High visibility and/or accessibility from public property.  Describe: DUE TO ITS HEIGHT, THE TREE IS VISIBLE FROM SEVERAL  NEIGHBOR WOODS NORTH, SOUTH, EAST, AND WEST. SEE EXHIBITS A.I-A.T.
High traffic area: X YesNo Tree is located in an area that has a high volume of vehicle, pedestrian or bike traffic and has a potential traffic calming effect.  Describe: Atthough Located on A DEAD END STREET, THE TREE IS A
1/2 BLOCK PROM GETTEN BLUD, AND A HIGH PEDESTRIAN THOROUGHFARE DUE TO THE PEDESTRIAN PASSAGE WAY TO EUCLID ST. AT THE END OF COOK ST.  Important wildlife habitat: X Yes No
Species has a known relationship with a particular local wildlife species or it provides food, shelter, or nesting to specific known wildlife individuals.  FOR EIGHTEEN YEARS I HAVE SEEN MANY HAWKS CROWS, OWLS,
ETC UTILIZE THIS TREE POR THEIR NEEDS.
Erosion control:YesXNo Tree prevents soil erosion. Describe:
Wind or sound barrier: X YesNo Tree reduces wind speed or mitigates undesirable noise.  Describe: SINCE THE REMOVAL OF THIS NORPOLK PINE'S "SISTER" TREE ON
4-20-2015, THE PROPERTY TENANTS AND I HAVE NOTICED THE
NEGATIVE EPPECTS OF ONE LESS TREE. DEFINITLEY EXPERIENCING

MOKE WIND AND SOUND Page 4 FROM THE NEIGHBORING SCHOOL.

SEE EXHIBITS C.1-C.3.

#### <u>Cultural</u>

Neighborhood appreciation:							
SLATED FOR REMOVAL THE ENTIRE STREET WAS UP IN ARMS. A PETITION CAN BE PROVIDED UPON REQUEST.							
Cultural appreciation:YesNone apparent Particular value to certain cultural or ethnic groups in the city.  Describe nature of appreciation:							
Planting contributes to neighborhood character:X_YesNo Tree contributes significantly to, or represents, neighborhood aesthetic.  Describe contribution:THE TREE IS SO MAJESTI (ALLY PRESENCED IN THE							
NEIGHBORHOOD THAT IT ALMOST DEPINES THE NEIGHBORHOOD SEE EXHIBITS CIC 3							
Profiled in a publication or other media:YesX_Unknown  Tree has received coverage in print, internet, video media, etc. Attach documentation if appropriate.  Describe coverage: PERSONNL CONNECTIONS TO THE MEDIA CAN							
EASILY BE CALLED UPON.							
Prominent landscape feature:							

Additional comments

PRESERVING THIS TREE PROVES MORE IMPORTANT SINCE IT'S SISTER" THEE, ANOTHER EQUALLY MAGNIFICENT MORFOLK PINE ON THE PROPERTY, WAS REMOVED ON APRIL 20th, 2015. TWO ARBORISTS PROM THE SP. PEPARTMENT OF URBAN PORESTRY CAME AND DEEMED REMOVAL UNNECESSATEY. THE FOREMAN OF THE CREW WHO REMOVED TWO PALMS AS WELL AS THE "SISTER" NORPOLK PROM THE PROPERTY ALSO DEEMED REMOVAL UNNECESSARY, BUT WELL CONTRACTED TO DO THEIR JOB PROM THE PROPERTY OWNER AND SOSPICIONED REAL ESTATE INVESTOR, DALE ROGERS. IT WASN'T UNTIL DALE WAS PLESSURED BY US THAT HE HELD OFF ON CUTTING DOWN THIS LAST LARGE TREE ON THE PROPERTY. HOWEVER WE ARE STILL UNCLEAR OF HIS INTENTIONS, WHICH MAKES AT LEAST TEMPORARY PROTECTION OF THIS TREE VITALLY IMPORTANT! HIS CREWS COULD SHOW UP ANY DAY POR REMOVAL OF THIS PRECIOUS TREE . THIS NURPOLK ISLAND PINE PROVIDES HOMES, FRIENDSHIP, AND SOLACE TO MANY LIVING THINGS IN THE NEIGHBORHOOD - AND WE TRUST THE CITY'S PROCESS FOR PROTECTION.

If you have any questions about this form, tree terms or tree concepts, please contact the Urban Forestry Council staff (below). It is acceptable if you cannot provide some of the information requested on this form.

A photograph of the tree must be submitted with this form.


Please attach optional supporting documents such as letters, arborist report, etc.

**Send to**: Urban Forestry Council, c/o Mei Ling Hui, 1455 Market Street, San Francisco, CA 94102 OR meiling.hui@sfgov.org


Any information you submit will be part of the public record.

The Public Records Act defines a "public record" broadly to include "any writing containing information relating to the conduct of the public's business prepared, owned, used or retained by any state or local agency, regardless of the physical form or characteristics." Govt. Code § 6252(e). The Sunshine Ordinance defines "public information" as the content of "public records" as defined in the Public Records Act. Admin Code § 67.20(b). Pursuant to the Public Records Act and Sunshine Ordinance, this document is a public record and will be available to the public upon request, at the hearing site, at the San Francisco Main Library, and on the Urban Forestry Council's website. Admin Code §§ 8.16, 67.7 (b), and 67.21(a).

Application received date	Received by
Tree evaluation form	UFC recommendation date
Board of Supervisors Decision	
Landmark Tree #	Title recorded date














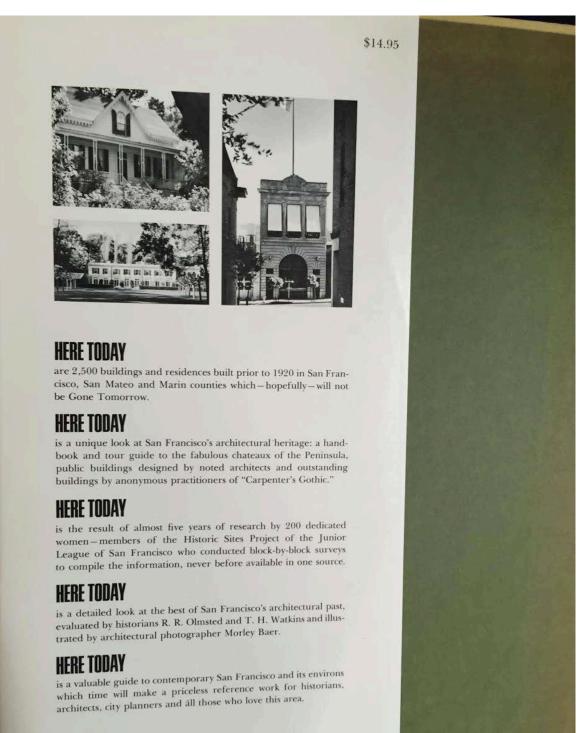


#### **EXHIBIT B.1**



Book Cover of *Here Today* 

#### **EXHIBIT B.2**



#### **EXHIBIT B.3**


EXH	EXHIBIT B.3		
a d	(1906)	Prominent features of this Shin. gle Style house include grand bays on two sides of the home, a triple lancet window in front and a delightful dormer with balcony.	
S			
	Cook Street		
d y y h s	<b>46</b> (c. 1870)	George J. Smith, a director of the Odd Fellows, planted his estate with many trees which he obtained from the cemetery. Today all that remains on his property is a one-story Ital- ianate home and carriage house.	
	137-39	The only two-story Italianate in	

# **EXHIBIT C.1**



Taken 4/20/2015

# **EXHIBIT C.2**



Taken 4/21/2015

# **EXHIBIT C.3**



Taken 4/23/2015



Edwin M. Lee Mayor

Mohammed Nuru Director

San Francisco Public Works 1 Dr. Carlton B. Goodlett Pl. Room 348 San Francisco, CA 94102 tel 415-554-6920

sfpublicworks.org

facebook.com/sfpublicworks twitter.com/sfpublicworks June 10, 2015

DALE T ROGERS TRUST c/o DALE T ROGERS TRUSTEE P.O. BOX 590814 SAN FRANCISCO CA 94159

Via email to <a href="mailto:dalerogers@alumni.haas.org">dalerogers@alumni.haas.org</a> and US Mail

Re: Designation of Norfolk Pine Tree at 46 Cook St. under the jurisdiction of the Department of Public Works

Dear Property Owner,

This letter serves to inform you that a member of the Planning Commission has contacted the Department of the Environment to indicate his intention to nominate the Norfolk Island Pine Tree (*Araucaria heterophylla*) located in the yard of your property at 46 Cook Street (Assessor's Block 1067, Lot 032) in San Francisco for Landmark Tree Status. The process to nominate the tree must now go before the Planning Commission, and then will be referred to the Urban Forestry council, which will then forward the nomination to the Board of Supervisors for a hearing in the near future.

In accordance with Section 810 (d) of the Public Works Code, I am issuing an emergency order designating this tree under the jurisdiction of Public Works, and notifying you that the tree cannot be removed without permit:

Director of the Department shall have the authority to issue an emergency order that temporarily designates a tree on private property or on any property under the jurisdiction of the Department to prevent the immediate removal of a tree. Upon initiation of a nomination pursuant to this Section, the entity initiating nomination shall immediately inform the Director who shall immediately cause a notice to be provided to the relevant department or private property owner informing them of the special permit and approval requirements pursuant to Section 810(f).

Therefore, this tree may not be removed without going through the special permit process from the Department of Public Works that is set forth in Public Works Code Section 810(f). Additional rules also apply to maintenance of the tree and any construction work on the property that may affect the tree. We encourage you to review the landmark tree designation process, which involves public hearings at the Urban Forestry Council and Board of Supervisors, and other applicable requirements

that are found in the Public Works Code Section 810. This law can be found at any local library or online through the City's website at sfgov.org. Please contact the Urban Forester at (415) 554-5349 if you have any questions regarding this matter or if you would like us to send you the relevant portions of the Public Works Code.

Sincerely,

Mohammed Nuru

Director